


City Utilities Design Standards Manual

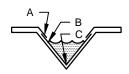
EROSION CONTROL BLANKETS SLOPE

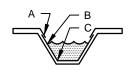
Created: January 31, 2012

Scale: N.T.S.

Revised: January 19, 2017







CRITICAL POINTS

- A. OVERLAPS AND SEAMS
- B. PROJECTED WATER LINE
- C. CHANNEL BOTTOM/SIDE SLOPE VERTICES

NOTES:

- 1. ROLL THE BLANKETS (A.) DOWN OR (B.) HORIZONTALLY ACROSS THE SLOPE.
- 2. HORIZONTAL STAPLE SPACING SHOULD BE ALTERED IF NECESSARY TO ALLOW STAPLES TO SECURE THE CRITICAL POINTS ALONG THE CHANNEL SURFACE.
- 3. IN LOOSE SOIL CONDITIONS, THE USE OF LONGER STAPLES MAY BE NECESSARY TO PROPERLY ANCHOR THE BLANKETS.